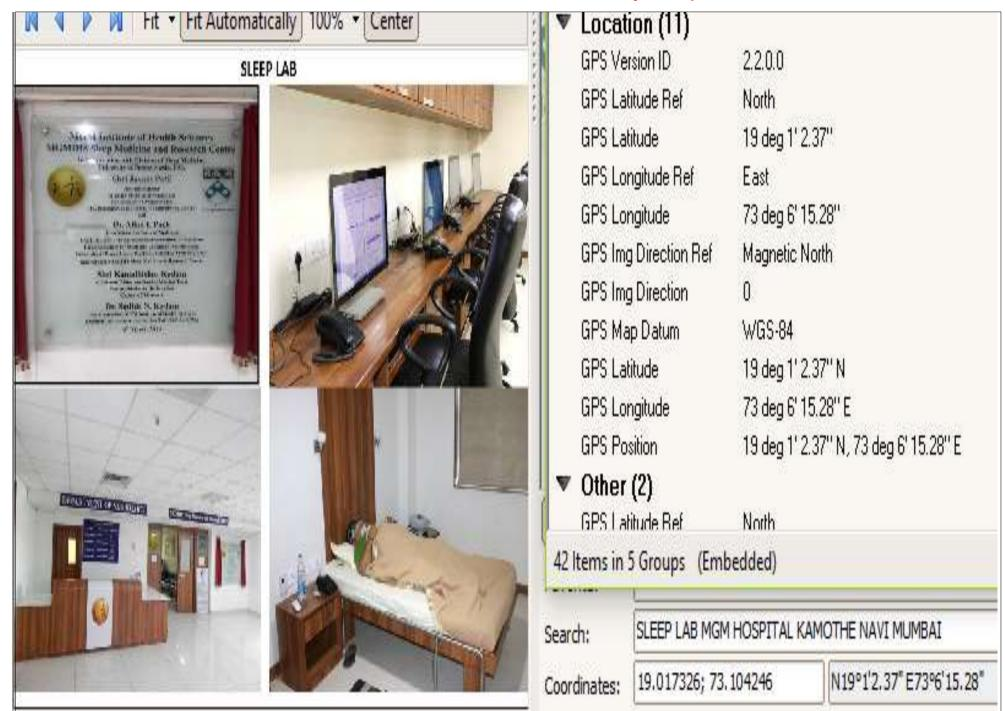
Central Research Facility: Sleep Lab



Skill Lab



NAVI MUMBAI

Central Research Facility: Omics Lab



Museum: NAVI MUMBAI & AURANGABAD

MUSEUM











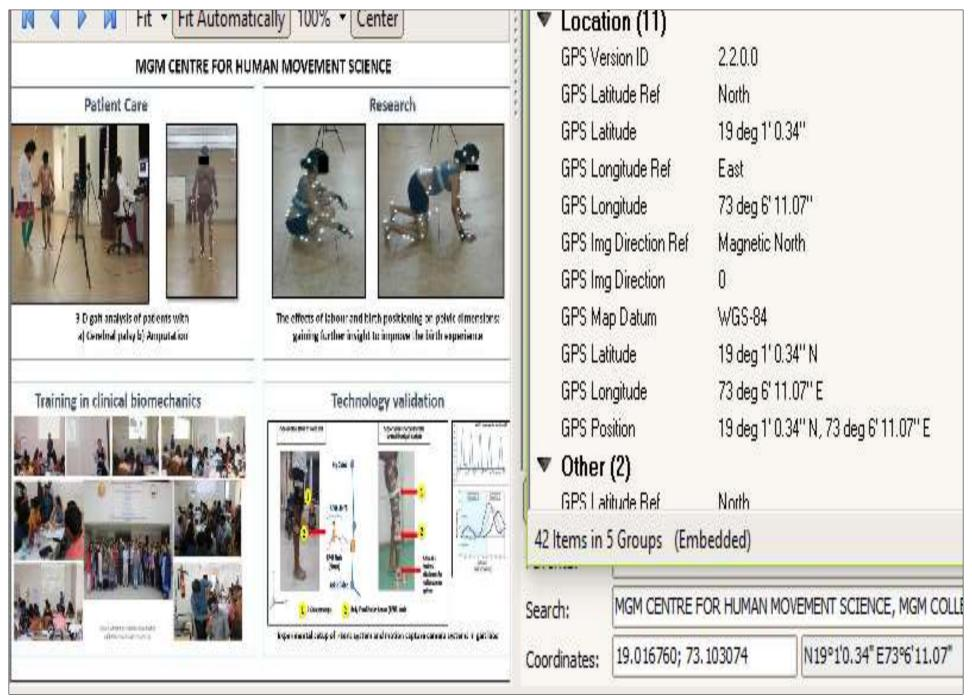






GPS Version ID 2.2.0.0 GPS Latitude Ref North 19 deg 1' 1.11" GPS Latitude GPS Longitude Ref East GPS Longitude 73 deg 6' 17.81" GPS Img Direction Ref Magnetic North GPS Img Direction 0 GPS Map Datum WGS-84 19 deg 1'1.11" N GPS Latitude GPS Longitude 73 deg 6' 17.81" E GPS Position 19 deg 1' 1.11" N, 73 deg 6' 17.81" E ▼ Other (2) GPS Latitude Bef North 42 Items in 5 Groups (Embedded) MUSEUM MGM MEDICAL COLLEGE NAVI MUMBAI Search: N19°1'5.80" E73°6'23.22" Coordinates: 19.018279; 73.106450

Central Research lab: Human Movement lab



Media Lab



AURANGABAD

Media Lab

Media Lab













GPS Version ID	2.2.0.0
GPS Latitude Ref	North
GPS Latitude	19 deg 52' 40.11"

GPS Longitude Ref East

GPS Longitude 75 deg 21' 15.12"

GPS Img Direction Ref Magnetic North

GPS Img Direction 0

GPS Map Datum WGS-84

GPS Latitude 19 deg 52' 40.11" N

GPS Longitude 75 deg 21' 15.12" E

GPS Position 19 deg 52' 40.11" N, 75 deg 21' 15.12" E

▼ Other (2)

GPS Latitude Ref North

42 Items in 5 Groups (Embedded)

.....

Search: MEDI LAB MGM COLLEGE AURANGABAD

Coordinates: 19.877808; 75.354199

N19°52'40.11" E75°21'15.12"

AURANGABAD

Central Research Lab Navi Mumbai

CENTRAL RESEARCH LAB





GPS Version ID 2.2.0.0

GPS Latitude Ref North

GPS Latitude 19 deg 1'1.45"

GPS Longitude Ref East

GPS Longitude 73 deg 6' 16.75"

GPS Img Direction Ref Magnetic North

GPS Img Direction (

GPS Map Datum WGS-84

GPS Latitude 19 deg 1' 1.45" N

GPS Longitude 73 deg 6' 16.75" E

GPS Position 19 deg 1' 1.45" N, 73 deg 6' 16.75" E

▼ Other (2)

GPS Latitude Ref North

42 Items in 5 Groups (Embedded)

Search:

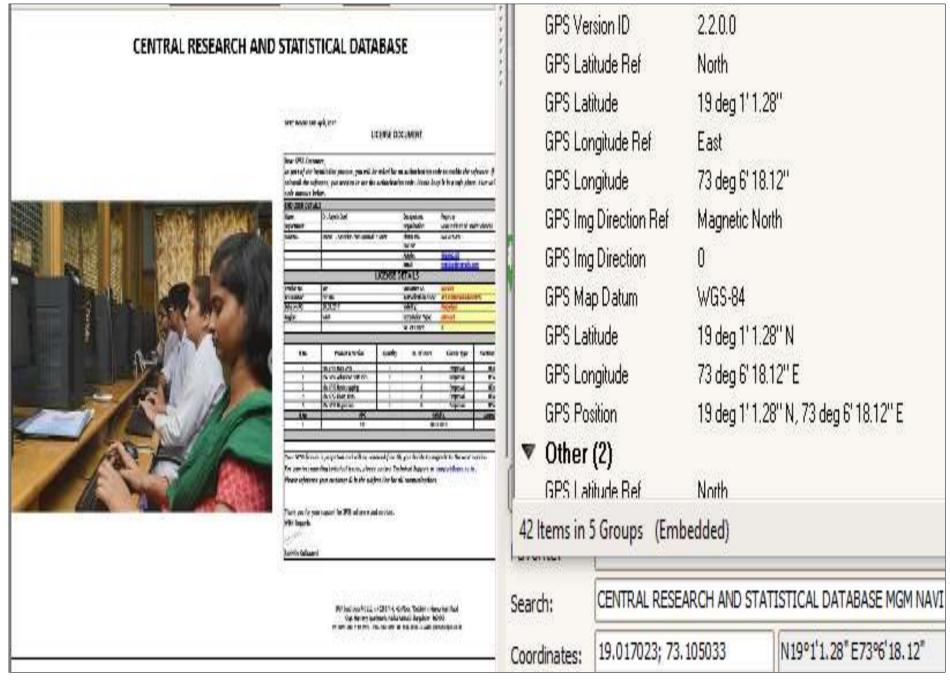
CENTRAL RESEARCH LAB MGM KAMOTHE NAVI MUMBAI

Coordinates: 19.01

19.017068; 73.104652

N19°1'1.45" E73°6'16.75"

Research and statistical database lab



Research and statistical database lab



Central Febrication Facility Navi Mumbai



Central Research Facility





Location (11)

GPS Version ID 2.2.0.0

GPS Latitude Ref

19 deg 1' 2.76" GPS Latitude

North

GPS Longitude Ref East

GPS Longitude 73 deg 6' 15.96"

GPS Img Direction Ref Magnetic North

GPS Img Direction 0

GPS Map Datum WGS-84

GPS Latitude 19 deg 1' 2.76" N

GPS Longitude 73 deg 6' 15.96" E

GPS Position 19 deg 1' 2.76" N, 73 deg 6' 15.96" E

Other (2)

GPS Latitude Ref. North

42 Items in 5 Groups (Embedded)

Search:

BLOOD BANK AND CENRAL LABORATORY MGM HOSPITAL KA

Coordinates:

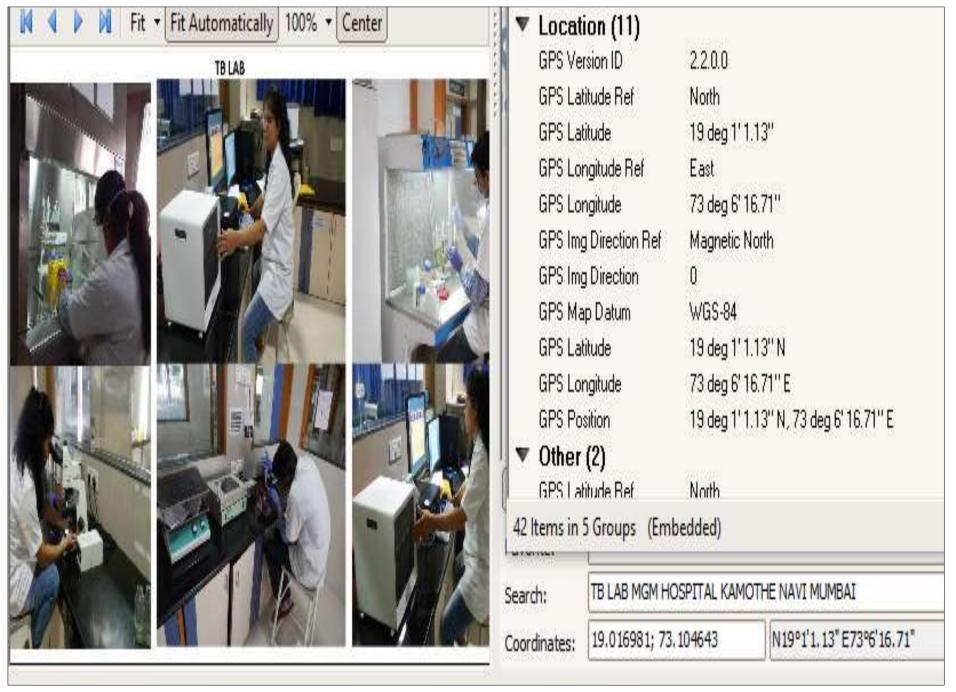
19.017432; 73.104433

N19°1'2.76" E73°6'15.96"

Animal House



infectious Disease Lab



Central Research facility



Clilnical Trial Center





